

# Yellowstone Summer

National Park Service U.S. Department of the Interior

#### Inside

- 2 Superintendent's welcome letter
- **3** Park regulations, visitor safety
- 4 Backcountry, boating, fishing information
- **5** Your safety in bear country
- 6 Services, schedules
- 7 Camping information
- 8 Visitor centers
- 9 Park highlights, tours, youth programs
- **10** Walking trails, cycling information, heritage tours
- **11** How geysers work, online offerings
- 12 Park partners
- 14 Passes and fees; Nearby NPS sites
- 15 Grand Teton NP
- **16** Park map, road construction
- Inserts NPS Centennial; Ranger Programs



**Park mission:** Preserved within Yellowstone National Park are Old Faithful and the majority of the world's geysers and hot springs. An outstanding mountain wildland with clean water and air, Yellowstone is home of the grizzly bear and wolf and free-ranging herds of bison and elk. Centuries-old sites and historic buildings that reflect the unique heritage of America's first national park are also protected. Yellowstone National Park serves as a model and inspiration for national parks throughout the world.

## Welcome to Yellowstone. We're glad you're here.

#### Top 10 things to know

As you enter the park, please become familiar with some of the rules and advisories that are important to a safe and enjoyable visit. More are described inside and online at

www.nps.gov/yell/planyourvisit/rules.htm

**Give wildlife a brake.** Unless posted slower, top speed throughout the park is 45 mph (73 kph). To assure yourself enough stopping distance if you encounter animals unexpectedly, please slow down.

Watch from pullouts. If you see wildlife while driving, do not stop or impede the safe and free flow of traffic along any portion of the roadway. Instead, find the next established pullout, park, and watch from a safe distance.

**Campfires** are allowed only in designated grills in park campgrounds, some picnic areas and specific backcountry campsites. Ask locally about current fire restrictions. Campfires must be extinguished before leaving unattended. **Do not approach wildlife**. You must stay at least 100 yards (91 m) from bears and wolves. A distance of 25 yards (23 m) is required from bison, elk, and other animals. Regardless of distance, if any animal changes its behavior due to your presence, you are too close.

Do not feed any wild animals,

including birds. Consuming human food is unhealthy and encourages aggressive behavior that may require management action. All food, trash, coolers, and cooking tools must be kept secure in a bear-proof container unless in immediate use.

**Stay on designated trails and boardwalks.** Ground in hydrothermal areas is fragile and thin, and there is scalding water just below. Visitors have fallen through and died here. Keep your children close at hand.

Unmanned aircraft are prohibited. Launching, landing, or operating unmanned aircraft on lands and waters administered by the National Park Service is prohibited. As you enjoy trails, **be bear aware**. You are safer hiking with groups of three or more. In areas of low visibility, make noise to avoid surprise encounters. Do not run from a bear under any circumstance. Carry bear spray and know how to use it safely.

**Control your pet.** Pets are not allowed on trails or boardwalks, in the backcountry or in hydrothermal basins. Where allowed, pets must be leashed and remain within 100 feet (30.5 m) of a road or parking area. Do not leave a pet unattended, tied to an object, or without adequate food, water, shade, ventilation, or other basic needs. Owners must bag and dispose of pet waste. We recommend that someone in your group remain with your pet to personally ensure their well being.

Cell phone service may be accessible in some developed areas and at the North and West entrances. Check with your provider for coverage areas. As a courtesy to others, please silence your mobile device while enjoying Yellowstone's natural features. Wi-Fi is available to visitors at the Mammoth Hotel lounge, the Old Faithful Snow Lodge, Lake Lodge cafeteria, and Grant Lodges for a fee.

| Emergency        | Dial 911     |
|------------------|--------------|
| Information line | 307-344-7381 |
| ТТҮ              | 307-344-2386 |
| Road updates     | 307-344-2117 |

Medical services • Yellowstone is on 911 emergency service, including ambulances. Medical services are available year round at Mammoth Clinic (307-344-7965), except some holidays. Services are also offered at Lake Clinic (307-242-7241) May 23–September 20 and at Old Faithful Clinic (307-545-7325) May 16–October 3.

#### Lodging, dining, and activity reservations

Xanterra Parks & Resorts 866-439-7375 (toll free) or 307-344-7311. TTY 307-344-5395 www.YellowstoneNationalParkLodges.com

**Lost and found** • Call 307-344-5387 to report or retrieve items lost in lodging facilities. To report or retrieve items lost in other parts of the park, call 307-344-2109.

**Accessibility** • A printed guide for visitors who use wheelchairs is available at all visitor centers. To arrange for an ASL interpreter for NPS ranger-led programs, call 307-344-2251 at least three weeks in advance.

All hazards NOAA weather radio • If you have a weather radio receiver, tune to 162.425 MHz (Mammoth area) or 162.450 MHz (Lake area) to receive hazardous weather alerts. You can also check for updates posted at www.crh.noaa.gov/riw/nwr/



http://twitter.com/YellowstoneNPS http://twitter.com/GeyserNPS www.facebook.com/YellowstoneNPS www.youtube.com/YellowstoneNPS www.flickr.com/photos/YellowstoneNPS instagram.com/YellowstoneNPS

#### Foreign language translations

歡迎光臨・欢迎光临・Vítejte・Bienvenue Willkommen・Benvenuti・ようこそ 환영합니다・Добро пожаловать・Bienvenido



Scan this QR code with a free app for your smartphone to link directly to foreign language translations on the park website. http://go.nps.gov/translate-ynp

The term QR code is a registered trademark of Denso Wave, Inc.



The development of new communication technology has changed the way visitors view, share, and experience the park.

# Your Yellowstone experience has been more than 140 years in the making

You are the reason that Yellowstone National Park exists here today. So are your children, and their grandchildren.

Since Yellowstone's founding as the world's first national park on March 1, 1872, it has evolved a complex stewardship mission to be both available and conserved for the enjoyment of all.

As you explore the park today, try to imagine what it was like to come here as one of those earliest visitors, and then also whether your experience will still be similar for those who visit in generations to come.

Many of the people who work and volunteer here enjoy sharing it with visitors since it allows them to see it fresh through your eyes. Please, seek us out –

- Step inside a visitor center and explore the exhibits and interpretive offerings.
- Carve time into your travel plans to attend a ranger walk, talk, or evening program. Our summer offerings begin Memorial Day weekend, and run through Labor Day weekend.
- Encourage your child to complete a Junior Ranger or Young Scientist activity booklet. Many rangers believe signing a finished booklet and leading a child through the Junior Ranger pledge is one of the most important and honor-bound duties we have.

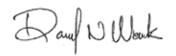
It turns out you also mean a great deal to the economies of our gateway communities. A study by the US Geological Survey economists shows that total visitor spending in the local economies surrounding Yellowstone amounted to more than \$421 million in 2014. This spending supported 6,662 jobs in the local area. The national park system as a whole, which hosted 292 million recreational visits in 2014, injected an estimated \$15.7 billion into local economies across the country, and supported 277,000 jobs nationwide. Clearly, even through hard times, Americans see national parks as valuable, and a good value.

If you have suggestions for how we can further improve your experience, fill out a comment form at a visitor center, make use of contact information published here or on the park website at www.nps.gov/yell


Have a safe visit and come back soon.



Superintendent Daniel N. Wenk



#### Keep your distance



- Federal regulations require you to stay at least 100 yards (91 m) away from bears and wolves, and at least 25 yards (23 m) away from all other wild animals, such as bison, elk, bighorn sheep, deer, moose, and coyotes.
- If an animal moves closer to you, you should move to maintain the appropriate distance.
- Do not surround, crowd, or disrupt an animal's path of movement.
- If other visitors put you or wildlife in danger, leave the scene and notify a park ranger.



#### These activities are prohibited within Yellowstone

- Willfully remaining near or approaching wildlife, including nesting birds, within any distance that disturbs or displaces the animal.
- Traveling off boardwalks or designated trails in hydrothermal areas.
- Throwing anything into thermal features.
- Swimming in hot springs.
- Removing or possessing natural or cultural resources (such as wildflowers, antlers, rocks, and arrowheads).
- Leaving detachable side mirrors attached when not pulling trailers.

#### Unmanned aircraft prohibited

Launching, landing, or operating unmanned aircraft on lands and waters administered by the National Park Service is prohibited. Please check at a Visitor Center or Ranger Station for further information.



**Park Tip Line** • To report a crime or criminal activity please call 307-344-2132. Leave as much detail

as you can. Remain anonymous, or leave a name and number.

- Traveling off-road by vehicle or bicycle.
- Camping outside of designated areas.
- Spotlighting wildlife (viewing with lights).
- Imitating elk calls or using buglers. Imitating wolf howls.
- Using electronic equipment capable of tracking wildlife.

For more information, consult 36 CFR and the Superintendent's Compendium posted online at www.nps.gov/yell/parkmgmt/ lawsandpolicies.htm

# Firearms—know your responsibilities.

Firearms are allowed in national parks pursuant to state and federal regulation. They are prohibited in facilities where signs are posted, such as visitor centers, government offices, and some concession operations. Discharge of firearms is prohibited. Possession and use of weapons, such as air guns, bows and arrows, spears and slingshots, is also prohibited. Details are available at www.nps.gov/yell/parkmgmt/ lawsandpolicies.htm

#### Keep your food secure

Do not feed any wildlife, including small mammals and birds. Consuming human food is unhealthy and encourages aggressive behavior that may require animals to be destroyed.



All food, trash, and scented items must be kept bear-proof at all times. Tents, truck beds, and picnic tables are not secure. In some areas, ravens have learned how to unzip packs and scatter the contents.

None of these items, even if clean and empty, may be left unattended at any time:

- Water and beverage containers
- Cooking or eating utensils
- Stoves and grills
- Coolers and ice chests
- Garbage—bagged or not
- condiments, even if in containersCosmetics and toiletries
- Pet food and bowls

Food, including

• Pails, buckets, and wash basins

#### Stay on boardwalks



You must stay on boardwalks and official trails around hydrothermal features. The ground surface is thin, and often overlies scalding water. Visitors have died here.

#### These activities require a permit

- Fishing
- · Boating or use of float tubes
- Overnight backcountry camping
- Travel with a service animal in the backcountry
- All commercial services
- Commercial filming, regardless of equipment, and photography with props or models
- Stock entry into the park requires Coggins testing

#### For your health

- Toxic gases may exist at dangerous levels in some hydrothermal areas. If you feel sick, leave immediately.
- Much of the park is above 7,500 feet (2,275 m). Allow yourself time to acclimate and drink plenty of liquids to avoid dehydration. Be aware of your physical limitations and don't over-exert. Visitors with cardiac or respiratory medical history may wish to consult a physician before a visit.

#### Backcountry camping



Overnight backcountry camping in Yellowstone requires a permit. Permits can be obtained 2 days before the start of your trip. Permits are free for dates prior to Memorial Day. From Memorial Day through September 10 a fee is charged for backcountry permits. Detailed information on backcountry permit fees and making advanced reservations is available online at www.nps.gov/yell/planyourvisit/backcountryhiking.htm

#### **Backcountry Offices are located at:**

- Albright Visitor Center
- Tower Ranger Station
- Bechler Ranger Station

• West Yellowstone Visitor

Information Center

• South Entrance

- Canyon Visitor Education
  Old Faithful Ranger Station Center
- Bridge Bay Marina
- Grant Village Visitor Center

### Boating

Motorized boating is allowed on most of Yellowstone Lake and on Lewis Lake. Only non-motorized boating is allowed on most other lakes. Only one river is open to non-motorized boating, the Lewis River channel between Lewis and Shoshone lakes. Permits are required for all boats and float tubes. Boaters must have a Coast Guard-approved wearable flotation device for each person.

All boat permits (motorized & non-motorized) can be purchased at the South Entrance, Grant Village Backcountry Office, and Bridge Bay Ranger Station. Float tube permits are available at Mammoth, Canyon, and Old Faithful backcountry offices; Northeast Entrance, and Bechler Ranger Station sell only.



All boats will be inspected by NPS rangers for Aquatic Invasive Species (AIS) when obtaining a permit. As a precaution, any type

of watercraft suspected of harboring AIS will be subject to a non-chemical decontamination treatment.

Transporting water, or any aquatic plants and animals into park waters is illegal. Aquatic Invasive Species are nonnative plants and animals that can cause irreversible harm to the park ecosystem. New Zealand mudsnails, whirling disease, and lake trout have resulted in loss of native fish and closure of some areas. Watercraft users and anglers are asked to inspect all items that may come in contact with park waters, ensuring that they are clean and dry. If you witness a violation, call 307-344-7381 or contact a ranger.

#### General fishing season opens May 23

The general fishing season opens May 23. However, some areas remain closed until July 15. Fishing permits are required in Yellowstone, state-issued fishing permits are not valid within the park. Anglers 16 years or older need a permit to fish in the park. Younger children can fish for free under certain conditions.

Anglers are responsible for knowing how to tell the difference between species. Native fish must be released unharmed back into the water immediately. These include:

- Arctic grayling
- cutthroat trout
- mountain whitefish

# Anglers help manage invasive lake trout

Yellowstone cutthroat trout species are the only native trout of the park. They provide an important source of food for many species of birds, and mammals including bears, river otters, and mink. Yellowstone Lake's native cutthroat trout are severely threatened by lake trout (Salvelinus namaycush), voracious predators that were introduced illegally to the lake before 1994. Because they can grow larger, occupy deeper areas of the lake, and spawn in the lake instead of shallow tributaries, lake trout do not support wildlife throughout the ecosystem the way that cutthroat trout do.

The park now targets lake trout with an intensive gillnetting program that begins each spring after ice is gone from Yellowstone Lake and continues into October. While managers don't expect to eliminate lake trout entirely, they do hope to limit growth of the population and to recover cutthroat trout to the greatest

#### Wild lands and wildfire

Wildfire may affect your visit. Smoke may be visible from ongoing fires, and changing conditions could impact your travel plans.

Naturally occurring fires are an important part of the ecosystem. Vegetation here has evolved in the presence of fire. Fire returns necessary nutrients to the soil and some species, like the lodgepole pine (pinus contorta), actually depend on fire.

Fire can alter habitat diversity by removing the forest overstory, allowing different plant communities to become established, or shifting boundaries between trees and grassland.

Periodic, patchy fires also reduce the amount of fuel available, and thereby help prevent larger, more expansive blazes across the landscape.

Special tackle restrictions are also in effect for park waters:

- · Hooks must be barbless.
- · Tackle and lures must be non-toxic. Leaded split-shot sinkers, soft lead-weighted ribbon, and other toxic tackle are not allowed.
- Bait is not allowed. Organic bait (worms, minnows, etc.) and inorganic bait (rubber worms, scented attractant, etc.) are both prohibited.

Permits are available as locations open. Inquire at ranger stations, visitor centers, or general stores, and at select locations outside the park. Regulations are posted at

www.nps.gov/yell/planyourvisit/fishing.htm

extent possible. Each year, visitors catch about 25,000–30,000 nonnative lake trout. Regulations require anglers to kill all lake trout that they catch in Yellowstone Lake and its tributaries.

More information is available online at www. nps.gov/yell/planyourvisit/fishing.htm



Each year, an individual lake trout can prey upon as many as 41 cutthroat trout.



K Campfires are allowed only in designated grills in park campgrounds, some picnic areas, and specific backcountry campsites. Ask locally about current fire restrictions.

#### Be prepared for bear country



Wildlife scientists note that there is an average of one bear attack in the park each year. In 2011, in separate incidents, two visitors were killed by bears inside the park. Your safety cannot be guaranteed.

Hiking in bear country takes appropriate preparation. Before you set out, be sure to learn what to do if you ever encounter a bear unexpectedly.

# You are most likely to encounter bears at park roadsides.

If you see a bear while driving, do not stop and do not block any portion of the road. Regardless of what other people do, keep moving to the next paved pullout and park safely. If the bear is within 100 yards, watch and take photographs from inside your car. If you do leave your vehicle to watch wildlife, please remember that Federal regulations require you to stay at least 100 yards (91 m) away from both bears and wolves.

# Store all food, trash, and scented items properly.

All food, trash, scented items, coolers, and cooking tools must be kept secure in a bearproof container or vehicle. Tents, truck beds, unattended packs, and picnic tables are not secure.

#### For your safety and the safety of others, please report all bear incidents and wildlife encounters to a park ranger immediately.

For more information about your safety in bear country visit www.nps.gov/yell/planyour-visit/bearsafety.htm

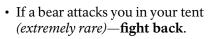
#### Hiking in bear habitat

- BE ALERT watch for bears, fresh tracks, or scat.
- MAKE NOISE in areas with limited visibility.
- CARRY BEAR SPRAY and know how to use it.
- AVOID HIKING ALONE—hike with three or more people.
- DO NOT RUN.

#### **Bear encounters**

Remember to check at local visitor centers or ranger stations for recent bear activity before hiking, and respect all bear management closure areas. Bears and other wildlife rely on carcasses for food and will protect a food source aggressively. Bears with cubs are especially dangerous.

- If you encounter a bear *(most common)*—**slowly back away.**
- If the bear charges at you *(rare)*—stand your ground and use bear spray.
- If a bear charges and makes contact with you (very rare)—fall onto your stomach and "play dead."
- If a bear stalks you, then attacks *(extremely rare)*—**fight back**.





#### **Bear spray**

#### Bear spray is proven to be highly successful at stopping aggressive behavior in bears.

Bear spray is sold at gift shops, outdoor stores, service stations, and bookstores inside the park, as well as in many stores in the surrounding towns.

#### If a bear charges at you:

- Remove the safety clip.
- Aim slightly downward and adjust for crosswind.
- Begin spraying when the charging bear is 30–60 feet (10–20 yards) away.
- Spray at the charging bear so that the bear must pass through a cloud of spray.

#### If the bear continues to charge:

• Spray into the bear's face.

Once discharged, it is difficult to tell how much spray remains in the canister. Follow

manufacturer's recommendations for canister replacement or disposal.

#### Rental

Bear spray is now available for rent at Canyon Village. Bear Aware LLC will rent 9.2 oz. Pepper Power<sup>©</sup> bear spray from

> a kiosk near the Canyon Visitor Education Center. The kiosk is located at the north end of the visitor center plaza, 20 yards from the main entrance.

Rentals include holster and belt, hiking safety information, and instructions on proper use of bear spray. Cost is \$9.25 per day or \$28.00 per week(3–7 days). Prices do not include tax. For more information visit **bearaware.com**. Bear Aware, LLC, is an authorized permittee of the National Park Service.

#### Recycling

Safe disposal of bear spray can be a challenge. It can't be taken on airplanes. And if thrown in the trash, it can injure others or become a hazard in landfills.

A group of private and public partners has developed a machine that safely removes active ingredients and propellant from each bear spray canister. The components are sorted for recycling and diverted from landfills.

Bear spray canisters can be recycled at park hotels, stores, visitor centers, backcountry offices, and ranger stations, as well as area camping stores, and the Bozeman airport.



EAR*aware* 

BEAR SPRAY RENTALS

|  | Canyon<br>Village   | Fishing<br>Bridge   | Grant &<br>West Thumb   | Lake &<br>Bridge Bay   | Mammoth<br>Hot Springs   | Norris   | Old Faithful   | Tower &<br>Roosevelt   | West Entrance &<br>Madison  |
|--|---|---|---|--|--|--|--|--|---|
| Visitor<br>information<br>bookstores,<br>books, videos,<br>maps, gifts, edu-<br>cational items<br>(?)          | Vinage<br>Visitor Education<br>Center<br>4/17–5/22<br>9 AM–5 PM<br>Limited services<br>5/23–9/7<br>8 AM–8 PM<br>9/8–9/30<br>8 AM–6 PM | Visitor Center<br>5/23–9/30<br>8 AM–7 PM  | Visitor Center<br>(Grant)<br>5/23–9/30<br>8 AM–7 PM<br>Information<br>Station (West<br>Thumb)<br>5/23–9/30<br>9 AM–5 PM       | впиде вау  | Albright Visitor<br>Center<br>Through 5/22<br>9 AM-5 PM<br>5/23-9/30<br>8 AM-7 PM<br>10/1 through<br>winter<br>9 AM-5 PM | Information<br>Station<br>5/23–9/30<br>9 AM–6 PM<br>Museum of the<br>National Park<br>Ranger<br>5/23–9/27<br>9 AM–5 PM | Visitor Education<br>Center<br>4/17–5/22<br>9 AM–6 PM<br>5/23–9/30<br>8 AM–8 PM<br>10/1–11/1<br>9 AM–5 PM                                | Rooseven   | West Yellowstone<br>Visitor Information<br>Center: NPS Desk<br>4/17–5/22: 8 AM–4 PM<br>5/23–9/7: 8 AM–4 PM<br>9/8–11/1: 8 AM–4 PM<br>Madison Information<br>Station<br>5/23–9/30<br>9 AM–6 PM |
| Medical clinic   |   |   |   | 5/22–9/19<br>307-242-7241  | Year-round,<br>except weekends<br>and some<br>holidays.<br>307-344-7965  |  | 5/15–10/2<br>307-545-7325  |  |   |
| Service<br>stations<br>snacks, drinks,<br>ice. All have<br>credit card ser-<br>vice at pumps<br>24 hours a day | Gas: 5/1–10/19<br>Repairs: 5/22–9/7<br>Wrecker:<br>5/1–10/11<br>LP gas available<br>Call 406-848-7548<br>for assistance               | Gas: 5/8–9/20<br>Repairs: 5/22–9/7<br>Wrecker:<br>5/22–9/7<br>LP Gas available<br>Call 406-848-7548<br>for assistance | Gas (Grant):<br>5/22–9/27<br>Repairs: 5/22–9/7<br>Wrecker 5/22–9/7<br>LP Gas available<br>Call 406-848-7548<br>for assistance |  | 5/8–10/5<br>LP gas available<br>Call 406-848-7548<br>for assistance  |  | Lower: 5/1–10/11<br>Upper:5/29–9/14<br>Repairs: 5/29–9/7<br>Wrecker:5/1–10/11<br>LP gas available<br>Call 406-848-7548<br>for assistance | 6/6–9/1<br>LP gas available<br>Call 406-848-7548<br>for assistance   |   |
| General stores<br>groceries, ice<br>cream<br>restaurant,<br>souvenirs,<br>apparel                              | 5/15–9/28<br>also has water<br>filling station  | 5/8–9/24<br>also has water<br>filling station   | Grant<br>5/29–9/21<br>also has footwear,<br>outdoor supplies  | Lake<br>5/22–9/21  | Year-round<br>no restaurant<br>lunch available<br>late fall to early<br>spring<br>also has water<br>filling station      |  | Lower: 5/22–9/28<br>Upper: 5/1–10/12<br>also have water<br>filling stations  | Tower<br>5/29–9/17<br>also has water<br>filling station  |   |
| Specialty/Mini<br>stores<br>recreation gear,<br>snacks, fast food<br>souvenirs                                 | Yellowstone<br>Adventures<br>4/17–11/2<br>Camping and<br>outdoor gear,<br>footwear, fishing<br>supplies                               |   | Grant<br>5/15–9/28  | Bridge Bay<br>5/29–9/7<br>Camping and<br>outdoor gear,<br>fishing supplies                       |  |  |  | Roosevelt<br>6/5–8/31  |   |
| Gift shops   | Canyon Lodge<br>5/29–9/20   |   | Grant Village<br>5/22–9/27  | Lake Hotel<br>5/15–10/4<br>Lake Lodge<br>6/10–9/27   | Mammoth Hot<br>Springs Hotel<br>4/24–10/18   |  | Old Faithful Inn<br>5/8–10/11<br>OF Snow Lodge<br>4/17–10/18<br>Old Faithful Lodge<br>5/15–10/9  | Roosevelt Lodge<br>6/5–9/7   |   |
| Hotel  | Canyon Lodge<br>5/29–9/20   |   | Grant Village<br>5/22–9/27  | Lake Hotel<br>5/15–10/4  | Mammoth Hot<br>Springs Hotel<br>5/1–10/12  |  | Old Faithful Inn<br>5/8–10/11<br>Old Faithful Snow<br>Lodge<br>5/1–10/18   |  |   |
| Cabins   | Canyon Lodge<br>5/29–9/13   |   |   | Lake Hotel<br>5/15–10/4<br>Lake Lodge<br>6/10–9/27   | Mammoth Hot<br>Springs Hotel<br>5/1–10/12  |  | OF Snow Lodge<br>5/1–10/18<br>Old Faithful Lodge<br>5/15–10/9  | Roosevelt Lodge<br>6/5–9/7   |   |
| Restaurants  | Canyon Lodge<br>5/29–9/20   |   | Grant Village<br>5/22–9/27<br>Lake House at<br>Grant<br>5/22–9/20   | Lake Hotel<br>5/15–10/4  | Mammoth Hot<br>Springs Hotel<br>5/1–10/12  |  | Old Faithful Inn<br>5/8–10/11<br>Old Faithful Snow<br>Lodge<br>5/1–10/18   | Roosevelt Lodge<br>6/5–9/7   |   |
| Cafeteria  | Canyon Lodge<br>5/23–9/13   |   |   | Lake Lodge<br>6/10–9/27  |  |  | Old Faithful Lodge<br>5/15–10/9  |  |   |
| Snacks<br>light meals,<br>fast food  | Picnic Shop<br>5/29–9/20  |   |   | Lake Hotel Deli<br>5/15–10/4   | Terrace Grill<br>4/24–10/18  |  | Old Faithful Inn,<br>Bear Paw Deli:<br>5/8–10/11<br>Old Faithful Snow<br>Lodge, Geyser   |  |   |
|  | Road, service, and program schedules may change.<br>Check locally and at www.nps.gov/YELL for current information.                    |   |   |  | Grill<br>4/17–11/1<br>Old Faithful Lodge<br>Bake Shop<br>5/15–10/9   |  |  |  |   |
| <b>Campgrounds</b><br>(details page 7)<br>** Reservations<br>accepted  | **Canyon<br>5/29–9/13<br>Norris<br>12 mi west,<br>5/15–9/28   | **Fishing Bridge<br>RV Park (hard-<br>sided units only)<br>5/8–9/20   | **Grant<br>6/21–9/20<br>Lewis Lake<br>9 mi south,<br>6/15–11/1  | **Bridge Bay<br>5/22–9/7<br>**Fishing Bridge<br>RV Park (hard-<br>sided units only):<br>5/8–9/20 | Mammoth<br>All year<br>Indian Creek<br>9 mi south<br>6/12–9/14<br>Norris<br>21 mi south<br>5/15–9/28                     | Norris<br>5/15–9/28  | **Madison<br>16 mi north<br>5/1–10/18  | Tower Fall<br>2.5 mi south<br>5/22–9/28<br>Slough Creek<br>6 mi east<br>6/15–10/7<br>Pebble Creek<br>20 mi east<br>6/15–9/28 | **Madison<br>5/1–10/18  |
| Showers 🖹  | Canyon<br>Campground<br>5/29–9/13   | RV park<br>5/8–9/20   | Grant<br>Campground<br>6/21–9/20  |  | Mammoth Hotel<br>5/1–10/12   |  | Old Faithful Inn<br>5/8–10/11  | Roosevelt Lodge<br>6/5–9/7   |   |
| Laundry  | Canyon<br>Campground<br>5/29–9/13   | RV park<br>5/8–9/20   | Grant<br>Campground<br>6/21–9/20  | Lake Lodge<br>6/10–9/27  |  |  | Snow Lodge<br>5/1–10/18  |  |   |
| Marina,<br>boat tours,<br>trail rides  | Trail Rides<br>6/25–9/6   |   |   | Bridge Bay<br>Dock rental<br>5/22–9/13<br>Boat Tours<br>6/15–9/13                                |  |  |  | Trail & Stagecoach<br>Rides 6/5–9/6<br>Cookout<br>6/6–9/12   |   |



All of your food, cooking utensils, and garbage must be kept secure unless in immediate use.

#### **Quiet hours**

During quiet hours, 10 PM to 6 AM, no loud audio devices or other noise disturbances are allowed. Where allowed, generators may operate only between 8 AM and 8 PM.

#### **Group camping**

Group camping (tents only) is available at Madison, Grant, and Bridge Bay for organized groups with a designated leader. Fees range from \$110 to \$360 (plus tax and utilities) per night, depending on group size. Advance reservations are required.

#### Food storage boxes

Food storage boxes are available at all of the campsites at Indian Creek, Pebble Creek, Slough Creek, and Tower Fall campgrounds. Many campsites in other campgrounds are also equipped with bear-proof storage boxes.



#### **Contact Xanterra Parks & Resorts**

P.O. Box 165, Yellowstone WY 82190 www.YellowstoneNationalParkLodges.com Reserve\_YNP@Xanterra.com Toll-free 866-Geyserland (866-439-7375) TDD 307-344-5395 Same-day reservations 307-344-7311

#### Key to campground features

- $\Delta$  Sites you can reserve
- $\Omega$  Rate does not include tax or utility pass-through
- **‡** Site with full hook ups
- A Accessible sites available
- F Flush toilets
- V Vault toilets
- S/L Pay showers/laundry onsite
- 2S Two showers included each night
- DS Dump station
- G Generators okay 8 AM to 8 PM

# Camping makes memories for a lifetime

#### First-come, first-served

Campsite availability is first-come, first-served at the following NPS-operated campgrounds: **Mammoth, Norris, Indian Creek, Lewis Lake, Pebble Creek, Slough Creek,** and **Tower Fall**. During peak season (late June to mid-August) campgrounds may fill. Arrive early to obtain a site.

#### **Reservable sites**

Reserve sites at **Canyon, Bridge Bay, Madison, Grant Village**, and **Fishing Bridge RV Park** through Xanterra Parks & Resorts. Hookups are available at Fishing Bridge RV Park, including water, sewer, and 50 amp electrical service. Fishing Bridge is restricted to hard-sided camping units. Tents and tent trailers are not allowed. There are no picnic tables or fire grates.

#### **Overflow camping**

There are no overflow camping areas available within Yellowstone. No camping or overnight vehicle parking is allowed in pullouts, parking areas, picnic grounds, or any place other than a designated campground. Additional camping may be available in neighboring communities.

#### Check-in and check-out

Check-in any time, but sites may not be available before 11 AM. Registration desks at Xanterra's campgrounds are open 7 AM to 10 PM during peak season, and 8 AM to 9 PM during early and late season. Check-out time is 11 AM.

#### Length of stay

Camping is limited to 14 days from July 1 through Labor Day (first Monday in September) and 30 days the rest of the year. There is no limit at Fishing Bridge.

#### Discounts

Holders of Senior and Access passes receive approximately a 50 percent discount on camping fees, except at Fishing Bridge, where no discounts apply.


#### Know your vehicle, tent, and tow sizes

If you want to reserve a site, you will be asked for the length and width of your tent, RV, or the combined length of your vehicle and anything you are towing. For non-reservable sites, use the total combined length of your vehicle and trailer to determine which campground can best accommodate your rig.

| In order of opening                        | Dates*    | Rate    | Sites | Elev (ft) | Features             | RV sites                                       |
|--|-----------|---------|-------|-----------|----------------------|--|
| Mammoth                                    | All year  | \$20    | 85    | 6,200     | A, F, G              | Most are pull-through                          |
| Madison $\Delta \Omega$                    | 5/1–10/18 | \$22.50 | 278   | 6,800     | A, F, DS, G          | Call for availability and reservations         |
| Fishing Bridge RV $\Delta \Omega \ddagger$ | 5/8–9/20  | \$47.75 | 346   | 7,800     | F, S/L, 2S, DS, G    | Call for availability and reservations         |
| Norris                                     | 5/15-9/28 | \$20    | >100  | 7,500     | A, F, G              | 2 sites are 50 ft (signed), 5 sites are 30 ft  |
| Tower Fall                                 | 5/22–9/28 | \$15    | 31    | 6,600     | V                    | All sites are 30 ft or less. Has hairpin curve |
| Bridge Bay $\Delta \Omega$                 | 5/22-9/7  | \$22.50 | 432   | 7,800     | A, F, DS, G          | Call for availability and reservations         |
| Canyon $\Delta \Omega$                     | 5/29–9/13 | \$27    | 273   | 7,900     | A, F, S/L, 2S, DS, G | Call for availability and reservations         |
| Indian Creek                               | 6/12–9/14 | \$15    | 70    | 7,300     | A, V                 | 10 sites are 35 ft, 35 sites are 30 ft         |
| Pebble Creek                               | 6/15–9/28 | \$15    | 27    | 6,900     | V                    | Some long pull-throughs                        |
| Slough Creek                               | 6/15-10/7 | \$15    | 23    | 6,250     | V                    | 14 sites at 30 ft – walk first to assess sites |
| Lewis Lake                                 | 6/15–11/1 | \$15    | 85    | 7,800     | V                    | All sites are 25 ft or less                    |
| <b>Grant Village</b> $\Delta \Omega$       | 6/21–9/20 | \$27    | 430   | 7,800     | A, F, S/L, 2S, DS, G | Call for availability and reservations         |

\*Campgrounds open at 8 AM of first date listed and close for the season at 11 AM of last date listed.

CAMPING INFORMATION



## **Famously hot features**

Yellowstone was established as the world's first national park primarily because of its unparalleled collection of geysers, hot springs, mudpots, and steam vents.

**Hot springs** are the most common hydrothermal features in the park. They vary from frothing mochalike boiling water to clear and calm pools of unfathomable depth.

**Mudpots** are acidic features with a limited water supply. Their consistency and activity vary with the seasons and precipitation.

**Fumaroles,** or steam vents, are the hottest hydrothermal features in the park. They are easier to see in cool weather.

**Travertine terraces** are found at Mammoth Hot Springs, where the interactions of water and lime-stone create chalk-white travertine.

**Geysers** erupt with steaming hot water. They are hot springs with narrow spaces in their plumbing, usually near the surface. The constrictions prevent water from circulating freely to the surface where heat would escape. The deepest circulating water can exceed the surface boiling point (199°F/93°C).



The Old Faithful Visitor Education Center is the educational gateway to the world's largest concentration of geysers and thermal features.

#### **Visitor centers**

Albright Visitor Center Located at Mammoth Hot Springs and open daily, year round, the center offers information, a bookstore, trip planning, and ranger programs.

Through 5/22 9 AM-5 PM 5/23-9/30 8 AM-7 PM Oct. 1 through winter 9 AM-5 PM Call 307-344-2263

#### Canyon Visitor Education Center

Explore Yellowstone's supervolcano and other aspects of its geology through interactive exhibits, including a Kugel globe and room-size relief map of Yellowstone. 4/17–5/22 9 am–5 pm: restrooms, lobby and info desk only.

| - 5          | 5                 | - |
|--------------|-------------------|---|
| 5/23-9/7     | 8 AM-8 PM         |   |
| 9/8-9/30     | 8 AM <b>-6</b> PM |   |
| 10/1-10/12   | 9 am-5 pm         |   |
| Call 307-344 | -2550             |   |

#### Fishing Bridge Museum and Visitor Center

Offers exhibits about the park's birds and other wildlife, and Yellowstone Lake's geology, including a relief map of the lake bottom. 5/23–9/30 8 AM–7 PM Call 307-344-2450 **Grant Visitor Center** Exhibits describe the park's historic fires of 1988. 5/23–9/30 8 AM–7 PM

#### 5/23–9/30 8 AM–7 PM Call 307-344-2650

# Madison Information Station

5/23–9/30 9 ам–6 рм Bookstore 9 ам–5 рм

Junior Ranger Station 5/23–9/7 9 ам–6 рм Call 307-344-2821

#### Museum of the National Park Ranger

Located one mile north of Norris, the museum presents the history of the park ranger profession through exhibits and videos, and through the stories of retired rangers who volunteer to staff the center. 5/23-9/27 9 AM-5 PM Call 307-344-7353

#### Norris Geyser Basin Museum and Information Station

Contains exhibits about the hydrothermal features of Yellowstone. 5/23–9/30 9 AM–6 PM Call 307-344-2812

Bookstore

10 ам-6 рм

#### Old Faithful Visitor Education Center

Yellowstone's newest visitor center offers dynamic exhibits about hydrothermal features. Geyser eruption predictions are posted, or call ahead.

| 4/17-5/22     | 9 ам-6 рм |
|---------------|-----------|
| 5/23-9/30     | 8 AM-8 PM |
| 10/1 - 11/1   | 9 ам-5 рм |
| Call 307-344- | -2751     |

#### West Thumb Information Station

Offers information about the adjacent geyser basin on the shore of Yellowstone Lake. 5/23–9/30 9 AM–5 PM Call 307-344-2650

#### West Yellowstone Visitor Information Center

Inside the West Yellowstone Chamber of Commerce Daily 5/1–5/21 8 AM–6 PM Daily 5/22–9/30 8 AM–8 PM Weekdays 10/1–4/30 8 AM–5 PM

NPS Desk–Open daily 4/17–5/22 8 AM–4 PM 5/23–9/7 8 AM–8 PM 9/8–11/1 8 AM–4 PM Call 307-344-2876

Road, service, and program schedules may change. Check locally and at www.nps.gov/YELL for current information.

#### Park highlights



Castle geyser

#### **Hydrothermal features** In the 50 miles between

Mammoth Hot Springs and Old Faithful, you will see travertine terraces at Mammoth Hot Springs, acidic thermal features at Norris Geyser Basin, mudpots and geysers at Fountain Paint Pot, plus beautiful hot springs at Biscuit and Black Sand basins near Old Faithful. West Thumb Geyser Basin is 17 miles east of Old Faithful. Mud Volcano is north of Yellowstone Lake.

#### Grand Canyon

The Grand Canyon of the Yellowstone River extends from south of Canyon Village north to Tower Junction. The most famous and spectacular section, including the Upper and Lower Falls, is seen from overlooks in the Canyon Village area.

The North Rim Drive features trails and overlooks that are wheelchair accessible. South



Lower falls

Rim Drive takes you to Uncle Tom's Point, where you can view the Upper Falls, and to Artist Point, where you can enjoy breathtaking scenery.

#### Lake Area

Yellowstone Lake is the largest high-elevation lake (above 7,000 feet) in North America. It has 141 miles of shoreline and is more than 400 feet deep.

With the Absaroka Mountains as a stunning backdrop, this area offers boating, fishing, hiking, wildlife viewing, and hydrothermal features. You can visit historic buildings, view hydrothermal activity, and see the Yellowstone River flow from the lake on its journey as the longest undammed river in America.

Four visitor areas lie along the lake's shoreline: Fishing Bridge, Bridge Bay, Lake Village, and Grant Village.

# Programs for young people



#### Junior Ranger rogram

If you are age 4 or older, you can become a Yellowstone Junior Ranger. Stop by any visitor center to purchase a new Junior Ranger


activity booklet for \$3. To earn your official Yellowstone Junior Ranger patch, you need to:

- Hike on a park trail or boardwalk.
- Complete the age-appropriate activities on geothermal geology, park wildlife, and fire ecology.
- Attend a ranger-led activity—such as a talk, guided walk, or evening campfire program—and get the ranger's signature.

Both children and adults benefit by learning more about the natural wonders of the park and sharing the fun of becoming a Junior Ranger.

#### **Expedition: Yellowstone!**

Live and learn in one of the most expansive outdoor classrooms. Yellowstone hosts teachers and their students in grades 4–8 in a five-day, curriculum-based residential program. Classes learn about the natural and cultural history of Yellowstone, investigate issues affecting the Greater Yellowstone Ecosystem, and promote stewardship and preservation in the park and in home communities. Emphasis is on learning through direct experience in the outdoors. Students participate with teachers and parent chaperones in hikes, field investigations, discussions, and journal writing. Find out more at www.nps.gov/yell/learn/education/index.htm.



#### Young Scientist Program

Children can become a Young Scientist by buying a self-guiding booklet for \$5 at the Canyon Visitor Education Center (ages 10 and older) or Old Faithful Visitor Education Center

(ages 5 and older). If you investigate the Old Faithful area, check out a Young Scientist Toolkit for the gear you need. Once you finish, you will be awarded a Young Scientist patch or key chain.

#### **Tours and activities**

#### Authorized guides and outfitters

Many authorized guides and outfitters are ready to show you the wonders of Yellowstone, and each has a unique approach. Make sure that your guide, tour company, or other commercial service is fully authorized by the park. Report unauthorized operators to a park ranger, or contact Concessions Management at 307-344-2271. Authorized providers are listed on the park website at

www.nps.gov/yell/planyourvisit/guidedtours.ht

#### **Yellowstone Association Institute**

Programs about wildlife, plants, geology, and history are perfect for curious adults and families who want to spend a day or more exploring the park with a knowledgeable guide. To find out more, call 406-848-2400 or visit www.YellowstoneAssociation.org

#### Xanterra Parks & Resorts

Under its concessions contract, Xanterra offers a wide variety of park tours and activities. In summer, visitors can enjoy photo safaris, partial or full-day tours, horseback and stagecoach rides, and boating and fishing adventures. In winter, there are partial or full-day tours by heated snowcoach, skiing, and snowshoe adventures. For more information, pick up an Experience Planner at any hotel or visit www.YellowstoneNationalParkLodges.com



#### **Outdoor ethics**

The National Park Service is a partner of **Leave No Trace**, a national education program promoting responsible outdoor recreation and stewardship of public lands through outdoor

skills and ethics. The seven front-country principles for Leave No Trace are:

- Know before you go
- Stick to trails and camp overnight right
- Trash your trash and pick up (pet) poop
- Leave it as you find it
- Be careful with fire
- Keep wildlife wild
- Share our trails and manage your pet

Learn how to minimize recreation impacts and protect wildlands for future enjoyment. Visit **www.LNT.org**. The member-driven Leave No Trace Center for Outdoor Ethics teaches people how to enjoy the outdoors responsibly. This copyrighted information has been reprinted with permission from the Leave No Trace Center for Outdoor Ethics: www.LNT.org



#### **Bicycle safely**



Bicycling is permitted on established public roads, parking areas, and designated routes. Bicycles are subject to the same traffic rules as automobiles and are prohibited on backcountry trails and boardwalks.

Regulations require that cyclists ride single file and we strongly recommend wearing a helmet and high visibility clothing. Park roads are narrow and winding with few shoulders. During April, May, and June, high snowbanks may make travel more dangerous. Road elevations range from 5,300 to 8,860 feet (1615 to 2700 meters), and services and facilities are relatively far apart. Be wary of over-exertion.

Some gravel roads are open to both bicycle and automotive traffic. Find information on routes and safety on the park website or pick up the *Bicycling in Yellowstone* brochure at a visitor center or ranger station.



The **Heritage and Research Center** is located just beyond the North Entrance in Gardiner, Montana. This stateof-the-art facility is home to Yellowstone National Park's museum collection, archives, research library, archeology lab, and herbarium. The temporary exhibit: *"The Hayden Survey Through the Eyes of the Artists"* chronicles the work of Henry Wood Elliott, Thomas Moran, and William Henry Jackson.

Although primarily a storage and research facility, tours provide an inside look at some of the collections. More than a century of historic records, nearly 90,000 photographic prints and negatives, 20,000 books and manuscripts, cultural and natural science specimens, archeological artifacts, and plant specimens from the earliest exploration of the park are curated within the facility.

Tours are available Tuesdays and Thursdays at 8 AM, May 26 through September 10, and are limited to 15 people. For reservations, call 307-344-2264.

#### Walking trails



Stretch your legs on self-guiding trails. Most offer wayside exhibits and a printed trail guide, available for a \$1 donation at trailheads and visitor centers.

#### Canyon Area

View the colorful Grand Canyon of the Yellowstone River and the Upper and Lower Falls from overlooks and walkways.

#### Forces of the Northern Range

Eight miles (12.9 km) east of Mammoth, exhibits describe how volcanoes, glaciers, and fire shaped the landscape, as well as identify the area's plants and animals.

#### Fort Yellowstone

Enjoy a walking tour of historic sites at Mammoth Hot Springs, from the time of U.S. Army, 1886–1918.

#### Fountain Paint Pot

View four types of hydrothermal features geysers, hot springs, fumaroles, and mudpots all in one place. Eight miles (12.9 km) north of Old Faithful.

#### Within the herd

Bison are animals of the grasslands; they eat primarily grasses and sedges. The bison is the largest land mammal in North America.

Cows, calves, and some younger bulls comprise a herd. Mature bulls spend most of the year alone or with other bulls. Except during the rut, or mating season in July and August. During the rut mature males display their dominance by bellowing, wallowing, and engaging in fights with other bulls. The winners earn the right to mate with receptive females.

After a gestation period of 9 to 9 1/2 months, calves are born in late April and May. Orange fur makes them easy to see, even from a distance. Look for bison in open country along the Lamar, Yellowstone, and Firehole rivers.

#### **Mammoth Hot Springs**

Explore along the boardwalks winding through ever-changing travertine terraces and enjoy a scenic drive through the Upper Terraces.

#### **Mud Volcano Area**

Discover turbulent and explosive mudpots, including Mud Volcano and Dragon's Mouth. Located six miles (9.6 km) north of Fishing Bridge Junction.

#### Norris Geyser Basin

Explore the hottest, most dynamic geyser basin. Norris includes Steamboat, the world's tallest geyser, and a variety of other geysers and hot springs.

#### **Old Faithful Area**

The world's largest concentration of active geysers is here. View Old Faithful Geyser, then walk past hundreds of active geysers and hot springs along the Firehole River.

#### **Old Faithful Historic District**

Enjoy a tour of this historic district, which includes Old Faithful Geyser, the Inn, and other historic buildings.

#### Two Ribbons

Two miles (3.2 km) east of the West Entrance, enjoy a trail that loops beside a stretch of the Madison River and through a lodgepole forest affected by the historic 1988 fires.

#### West Thumb Geyser Basin

The boiling springs in this basin, including the famous Fishing Cone, discharge their waters into chilly Yellowstone Lake.



# How do geysers work?



Lonestar Geyser

The Upper Geyser Basin of Yellowstone National Park has the largest concentration of geysers in the world. Geysers are hot springs with narrow spaces in their plumbing, usually near the surface. These constrictions prevent water from circulating freely to the surface where heat would escape. The deepest circulating water can exceed the surface boiling point (199°F/93°C).

The surrounding pressure also increases with depth, similar to the ocean. Increased pressure exerted by the enormous weight of the overlying rock and water prevents the water from boiling as it heats up.

As the water rises, steam forms. Bubbling upward, steam expands as it nears the top of the water column until the bubbles are too large and numerous to pass freely through the constrictions. At a critical point, the confined bubbles actually lift the water above, causing the geyser to splash or overflow. This decreases pressure on the system, and violent boiling results. Tremendous amounts of steam force water out of the vent, and the eruption begins.

Water is expelled faster than it can enter the geyser's plumbing system, and the heat and pressure gradually decrease. The eruption stops when the water reservoir is exhausted or when the system cools.

Yellowstone's geyser basins contain fountaintype geysers and cone-type geysers. Fountaintype geysers shoot water out in various directions from a pool of water. Cone-type geysers, like Lonestar Geyser (photo left) erupt in a concentrated jet of water from inside a rock formation.

# Where biology and geology thrive

Among the first life forms to evolve on earth were microbes whose descendants now live in extreme high-temperature, sometimes acidic, habitats like those in and around thermal features. The heat-loving microorganisms called thermophiles-"thermo" for heat, "phile" for lover-survive and thrive in Yellowstone's active volcanic environment.

Nourished by energy and chemical building blocks available in the hot springs, the microbes construct vividly colored communities. Community shapes, colors, and locations vary depending on the types of microbes, the pH (acidity or alkalinity), and the temperature of the feature.

Millions of individual microbes can connect into long strands called filaments. Some filaments tangle, forming mats. Flowing water brings other microbes, organic matter, and minerals that add to the mat. Mats can be thin as tissue paper or thick as lasagna. Due to their fragility, they must not be touched.

Dozens of types of microbes from all three domains of life can exist in these mats, from Archea in the hottest, most acidic features to the more widespread Bacteria and Eukarya.



Microorganisms thrive in the shallow pools around a geyser cone.

Thermophiles and their environments provide a living laboratory for scientist who continue to study the many mysteries of Yellowstone's extreme habitats.



# **Digital #YellowstoneNPS**

Connect to Yellowstone from anywhere in the world. Get started on the park website. Plan your visit, customize your trip to the park at www.nps.gov/yell.

Webcams • Stay connected to Yellowstone's dynamic landscape through park webcams located at Old Faithful, Mammoth Hot Springs, and Mount Washburn Fire Lookout: www.nps.gov/yell/photosmultimedia/webcams.htm

#### Follow @YellowstoneNPS



Old Faithful has its own following @GeyserNPS on Twitter. This feed offers predictions for the eruption of Old Faithful Geyser  $\pm$  10 minutes throughout the day.

Videos and podcasts • Learn about Yellowstone's treasures through videos available on the park website, the YellowstoneNPS YouTube channel, or free from iTunes.

- Minute out in it: video shorts of the special sights and sounds of Yellowstone.
- Visiting Yellowstone: A series of orientation videos.
- Exploring Yellowstone: Ranger Bach takes you on a tour of the Upper Geyser Basin, home to Old Faithful Geyser.
- Inside Yellowstone: Short ranger talks on park features and processes.
- Yellowstone InDepth: Major park issues are discussed by park rangers, scientists, historians, and visitors.

Canon U.S.A., Inc., through a grant to the Yellowstone Park Foundation, supports multimedia education projects. These include the Old Faithful live-streaming webcam, more than one hundred videos and podcasts, and the new geyser app.

#### Free NPS Yellowstone Geysers app



Discover the natural wonder of the most famous geyser of all, Old Faithful, and other geysers with this free app that you can use during your visit to the park and at home. App access in the park is limited by cellular network availability.



#### **EDUCATIONAL PARTNER SINCE 1933**

The Yellowstone Association,

in partnership with the National Park Service, connects people to Yellowstone National Park and our natural world through education.

# NSPRE EDUCATE PRESERVE

**JOIN US** to support the park and receive a quarterly magazine, as well as discounts on educational products and programs. Annual membership begins at \$35.00.

**EXPERIENCE** Yellowstone your way with the Yellowstone Association Institute. We offer a variety of fun and affordable learning adventures that help foster lifelong connections to Yellowstone and the natural world.

**VISIT** any of our 10 Park Store locations: Mammoth Hot Springs, Canyon, Fishing Bridge, Grant Village, West Thumb, Old Faithful, Madison, Norris, Bozeman Yellowstone International Airport, Gardiner (*YA Headquarters*).



## Yellowstone Association

YellowstoneAssociation.org • 406.848.2400

تَ 🖓 🔁 👻

#### SETTING the STANDARD for AMERICA'S NATIONAL PARKS

DELAWARE NORTH OPERATES TWELVE GENERAL STORES IN YELLOWSTONE NATIONAL PARK. EACH STORE IS UNIQUE IN ARCHITECTURE, AND LOCATED IN SCENIC SETTING THAT IS ALWAYS CONVENIENT. OFFERINGS INCLUDE FOOD AND BEVERAGE SERVICES, GROCERY, SOUVENIRS, APPAREL, OUTDOOR GEAR AND SUPPLIES. VISITORS WILL FIND OUR STAFF TO BE HELPFUL IN ASSISTING WITH MERCHANDISE, SCENIC STOPS OR WILDLIFE SIGHTINGS

Food and beverage services offer a variety of selections to satisfy any wilderness hunger. Relax to a cup of coffee, scoop of ice cream, or trail ready snacks while taking in the wonders of Yellowstone.

Discover volumes of books and explore the wide spectrum of collectibles and novelties in our souvenir areas. Our apparel departments provide a variety of items relating to the different areas of the Park. We offer supplies for a cookout, a night of camping, and a day of fishing, hiking, boating, and wildlife watching.

Visit Old Faithful, Fishing Bridge and Canyon Stores to experience our Pathways to Yellowstone program and meet talented local artists and authors.

Our award winning Environmental Management System, GreenPath, has a goal to provide stewardship and hospitality services to our guests while simultaneously preserving the natural wonders where we operate.



GreenPath.

Delaware North is an authorized concessioner or the National Park Service.

LLOWSTONE IONAL PARK LODGES Legendary Hospitality by Xanterra Yellowstone.

www.VisitYellowstonePark.com



#### Adventures on Water

Yellowstone Lake Scenicruise \$17 Adult \$10 Child (3-11) Guided Fishing/Sightseeing Boat Tours (2-hour minimum) \$90 per hour - 6 Passenger Boat Rental Row Boats \$10 per hour (2-4 people) 18' 40hp Outboard Boats \$50 per hour (2-6 people) Backcountry Shuttle Service \$95 per hour, 2-hour minimum

#### Wild West Adventures

Horseback Rides (8 years and older) \$68 2-hour ride \$45 1-hour ride Old West Dinner Cookout Wagon - \$57 Adult \$46 Child (3-11) 1-Hour Horseback -\$76 Adult \$66 Child (8-11) 2-Hour Horseback -\$85 Adult \$78 Child (8-11) Stagecoach Adventure \$13.50 Adult \$7 Child (3-11) ADVENTURES ON LAND Twilight on the Firehole Tour \$34 Adult \$17 Child (3-11)

S34 Adult S17 Child (3-11) Geyser Gazers Tour \$26 Adult \$13 Child (3-11) Firehole Basin Adventure \$50 Adult \$25 Child (3-11) Lamar Valley Wildlife Excursion \$70 Adult \$35 Child (3-11) Picture Perfect Photo Safari \$90 Adult \$45 Child (1 & Under)

\$90 Adult \$45 Child (11 & Under) Circle of Fire Tour \$75 Adult \$37.50 Child (3-11)

Evening Wildlife Encounters \$61 Adult \$30.50 Child (3-11) Yellowstone Lake Butte Sunset Tour \$35 Adult \$17.50 Child (3-11) Wake up to Wildlife Tour

\$83 Adult \$41.50 Child (3-11 Yellowstone in a Day Tour \$105 Adult \$52.50 Child (3-11)

For Reservations & Information: 307-344-7311 | TTY: 307-344-5395 YellowstoneNationalParkLodges.com



For more information, pick up a Yellowstone Experience Planner at any hotel, activities desk, or campground.

Tour reservations can be made at any hotel or campground front desk.

All rates are subject to change and do not include tax or utility fee.



PHOTO: GRIZZLY BEAR SWIMMING IN LAMAR RIVER; JIM FUTTERER/YA

# **Partners Protect and Preserve**

#### **The National Park Service mission**

The National Park Service preserves unimpaired the natural and cultural resources and values of the national park system for the enjoyment, education, and inspiration of this and future generations. The National Park Service cooperates with partners to extend the benefits of natural and cultural resource conservation and outdoor recreation throughout this country and the world.

As an integral part of our mission, Yellowstone National Park, park concessioners, and park partners are committed to reducing the ecological footprint of park operations and preserving natural resources through sustainable practices. During your time in Yellowstone and beyond, we encourage you to do your part by practicing the following:



Please properly dispose of all waste items. Recycling bins are located throughout the park for plastic, glass, metal, paper, cardboard, propane canisters, bear spray, batteries, and more.

Yellowstone National Park encourages you to stay hydrated during your visit. Please use a reusable water bottle and fill it up for free at our many water filling locations.



In an effort to reduce harmful emissions from idling, please turn your vehicle off while you are parked or stopped for more than 30 seconds. Emissions can also be reduced by carpooling and utilizing transportation services to tour the park.




Reduce energy use by turning off lights, heat, and electrical devices when you leave your rooms.




Help reduce water consumption by being aware of your water use. Turn water off while brushing your teeth, shorten showers, and participate in towel and linen reuse programs if you are staying in park lodging.

This sustainability message is brought to you by the Yellowstone Environmental Coordinating Committee, a team of National Park Service employees, park concessioners, and non-profit partners working together to combine extensive resources to elevate the potential for sustainability achievements in Yellowstone National Park. The YECC is comprised of representatives from Delaware North Companies, Medcor Inc., National Park Service, Xanterra Parks & Resorts, Yellowstone Association, Yellowstone Park Foundation, and Yellowstone Park Service Stations



# CALL FOR ENTRIES





# YELLOWSTONE JKEVEK PHOTO CONTEST

Prizes and Exhibitions! Winning photos will be published on the cover and inside Nature's Best Photography magazine.

# Enter June 1 until Sept. 10, 2015:

WWW.YPF.ORG/CONTEST

#### **Entrance fees**

Yellowstone and Grand Teton national parks charge separate entrance fees. People visiting both parks can save money by purchasing a two-park pass or an Interagency Annual Pass (see description at right). Refer to the chart below to find the best value for your trip.

| Entrance Fees (Valid for 7 days with receipt)                 |           |                          |  |  |  |
|---|-----------|--------------------------|--|--|--|
| Private Vehicle   | \$30      | \$50*                    |  |  |  |
| Motorcycle  | \$25      | \$40*                    |  |  |  |
| Per Person (Walk-in, bicycle)                                 | \$15      | \$20*                    |  |  |  |
| *Includes Grand Tetor   | n Nationa | l Park                   |  |  |  |
| Annual Passes (Photo ID required)                             |           |                          |  |  |  |
| Yellowstone National Park                                     |           | \$60                     |  |  |  |
| Interagency (multiple federal fee areas)                      |           | \$80                     |  |  |  |
| Active Duty Military  |           | Free <sup>§</sup>        |  |  |  |
| <b>Lifetime Passes</b><br>(US Citizens / Permanent Residents) |           |                          |  |  |  |
| Interagency Senior (age 62 +)                                 |           | <b>\$10</b> <sup>‡</sup> |  |  |  |
| Interagency Access<br>(Permanently disabled)                  |           | Free <sup>‡</sup>        |  |  |  |

§ Annual pass for active duty U.S. military and dependents with proper identification: CAC or DD Form 1173.

<sup>‡</sup>Golden Age Passports and Golden Access Passports are still accepted, or can be exchanged for newer passes.

# 

Great Falls

NP

#### **Interagency Annual Pass**



The pass is not good for camping or for some other fees such as concessionaire parking fees at Mount Rushmore, or cave tours at various parks. Inquire locally.

#### Already paid?

Apply the cost of your Yellowstone entrance fee to the purchase of this pass at Yellowstone Association stores located in visitor centers, at the Bozeman Yellowstone Airport, and Gardiner.

Livingston

Red Lodge

406-222-0850

888-281-0625

Virginia City

800-829-2969

406-646-7701

Wyoming

800-393-2639

307-733-3316

Fort Union

Trading Post NHS

Theodore

**Roosevelt NP** 

Dickinson

Cody

Jackson

West Yellowstone

#### Area chambers of commerce

Idaho Idaho Falls 866-365-6943

Montana

**Big Sky** 406-995-3000 Billings

800-735-2635

Bozeman 800-228-4224

Cooke City-Silver Gate

Cities

Interstate Highway

State Boundaries

National Park Site

National Forest

406-838-2495 Gardiner

406-848-7971

æ

 $(\uparrow)$ 



America the Beautiful: National Parks

This Interagency Annual Pass is valid at federal

and wildlife refuges, where entrance fees are charged. You can purchase this pass at one of Yellowstone's entrance stations, at Yellowstone Association bookstores (inside visitor centers),

recreation sites, including national parks

and Federal Recreational Lands Pass

or visit http://store.usgs.gov/pass

#### **Area National Park Service sites**

Idaho Craters of the Moon National Monument Arco, ID 83213 208-527-1300 www.nps.gov/crmo

City of Rocks NR Alamo, ID 83312 208 824-5901 www.nps.gov/ciro

Hagerman Fossil Beds National Monument Hagerman, ID 83332 208 933-4100 www.nps.gov/hafo

Minidoka Internment National Monument Hagerman, ID 83332 208-933-4127 www.nps.gov/miin

Nez Perce National Historic Park Spalding, ID 83540 208-843-7020 www.nps.gov/nepe

#### Montana

**Big Hole Battlefield** Wisdom, MT 59767 406-689-3155 www.nps.gov/biho

**Bighorn Canyon** National Rec. Area Fort Smith, MT 59035 406-666-2412 www.nps.gov/bica

Little Bighorn National Monument Crow Agency, MT 59022 406-638-3217 www.nps.gov/libi

Glacier NP W. Glacier, MT 59936 406-888-7800 www.nps.gov/glac

Grant-Kohrs Ranch National Historic Site Deer Lodge, MT 59722 406-846-2070 www.nps.gov/grko

#### Wyoming

Devil's Tower National Monument Devil's Tower, WY 82714 307-467-5283 www.nps.gov/deto

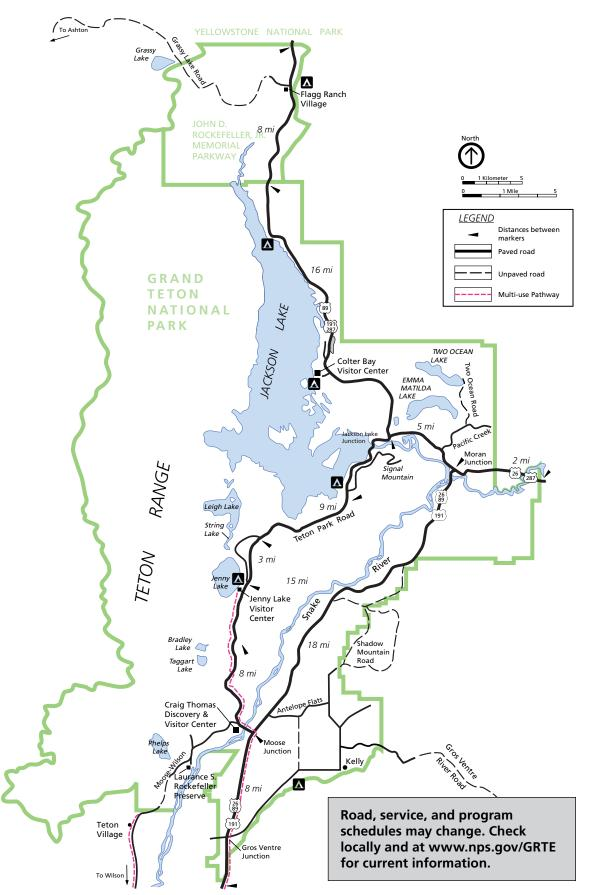
Fort Laramie National Historic Site Ft. Laramie, WY 82212 307-837-2221 www.nps.gov/fola

Fossil Butte National Monument Kemmerer, WY 83101 307-877-4455 www.nps.gov/fobu

John D. Rockefeller, Jr. Memorial Pkwy Moose, WY 83012 www.nps.gov/jodr



ΜΟΝΤΑΝΑ



Ask locally or call 307-739-3614 for updates on Grand Teton road construction projects.

#### Campgrounds

Park campgrounds are run by park concessionaires and are **first come, first served.** All sites cost \$22.00. Operating seasons vary. Ask at park entrance stations or visitor centers for current status updates.

Jenny Lake is open to tents only. Other campgrounds accommodate tents, trailers, and recreational vehicles. The maximum stay is seven days at Jenny Lake, 14 days at other campgrounds, 30 days total per year.

There is a 30-foot restriction in effect at Signal Mountain and Lizard Creek. All of the park's campgrounds have modern comfort stations. There are RV sites with full hookups at Colter Bay RV park and at Headwaters Campground and RV park. Hookups are also available at Gros Ventre and Signal Mountain campgrounds.

- Colter Bay, 335 sites, usually fills by evening
- Gros Ventre, 300 sites, rarely fills
- Jenny Lake, 49 sites, usually fills by 9 AM
- Lizard Creek, 60 sites, usually fills by evening
- **Signal Mountain**, 81 sites, usually fills by noon. 24 electric hookups, 1 full hookup.

#### More next door



Teton Range from Schwabachers Landing.

**Grand Teton National Park** offers spectacular scenery, campgrounds, exhibits, and an abundance of outdoor activities. Hiking, sightseeing, boating, floating the Snake River, horseback riding, and fishing are all available depending on seasonal conditions.

**Backcountry camping** requires a permit from the Craig Thomas or Colter Bay visitor centers, or the Jenny Lake Ranger Station. Walk-in permits are \$25, permits with a reservation are \$35.

**Boating** requires a Grand Teton boating permit, sold at most visitor centers. A Wyoming fishing license is required to fish in the park.

**Grand Teton Guide**, the park newspaper, is available at entrance stations and visitor centers, or on the park website at www.nps.gov/grte

#### **Visitor centers**

**Colter Bay Visitor Center** (*May 9 to October 12*) Information, exhibits, audiovisual programs, permits, and publication sales. 307-739-3594

#### Craig Thomas Discovery and Visitor Center

Information, audiovisual programs, exhibits, permits, publication sales. 307-739-3399

**Flagg Ranch Information Station** (*June 1 to September 7*) 307-543-2372

**Jenny Lake Ranger Station** (*June 6 to September 6*) Climbing information and permits. 307-739-3343

Jenny Lake Visitor Center (May 15 to September 23) Information, publications sales, 307-739-3392

**Laurance S. Rockefeller Preserve Center** (*May 30 to September 30*) Sensory exhibits and orientation to an eightmile trail network. 307-739-3654.

#### Lodging

Colter Bay Cabins 800-628-9988

Colter Bay RV Park 800-628-9988

Dornan's Spur Ranch Cabins 307-733-2522

Headwaters Lodge & Cabins at Flagg Ranch 307-543-2861, 800-443-2311

Jackson Lake Lodge 800-628-9988

Jenny Lake Lodge 307-733-4647; 800-628-9988

Signal Mountain Lodge 800-672-6012

